Confluence Parkway/Wenatchee Confluence State Park Community Outreach & Survey April 18, 2022 Justin Erickson/Neil Neroutsos

CHELAN COUNTY

Why We're Here Today

- Summary of outreach
- Survey review
- Next steps





Summary of Outreach

- Held two workshops at the CTC and two self-guided trail walks on March 30, with about 100 attendees
- Online survey ran March 21 April 4, receiving about 970 responses, including letters/emails
- Process promoted via:
 - Print/radio ads
 - Press release/media interviews
 - ➤ Webpage
 - Social media
 - Emails to key stakeholders
 - Both English & Spanish outreach

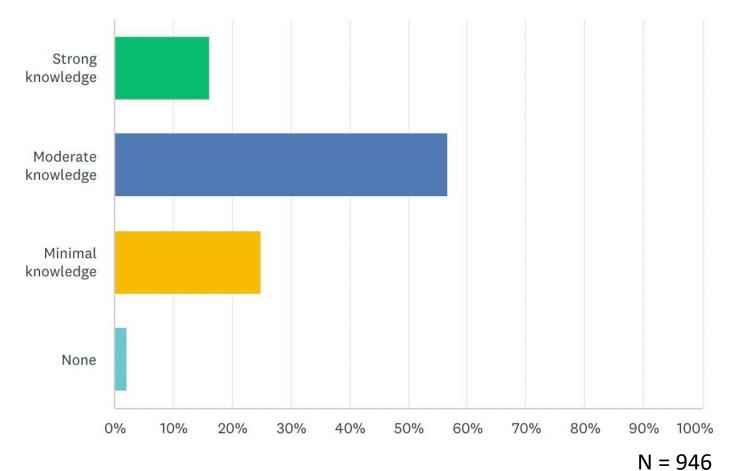




Survey Review

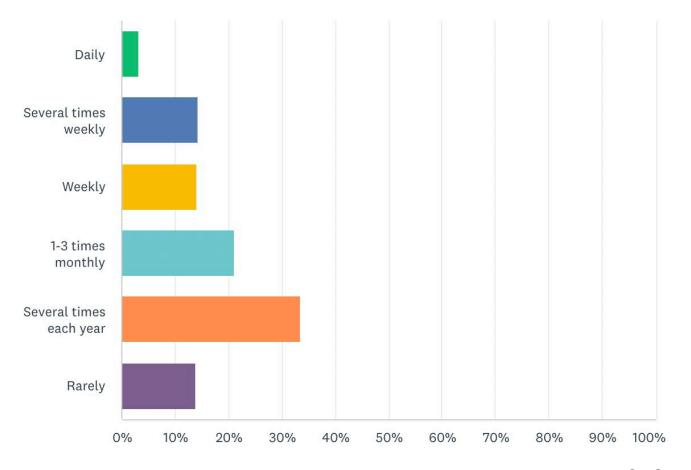


Q1: How much do you know about the Confluence Parkway project?



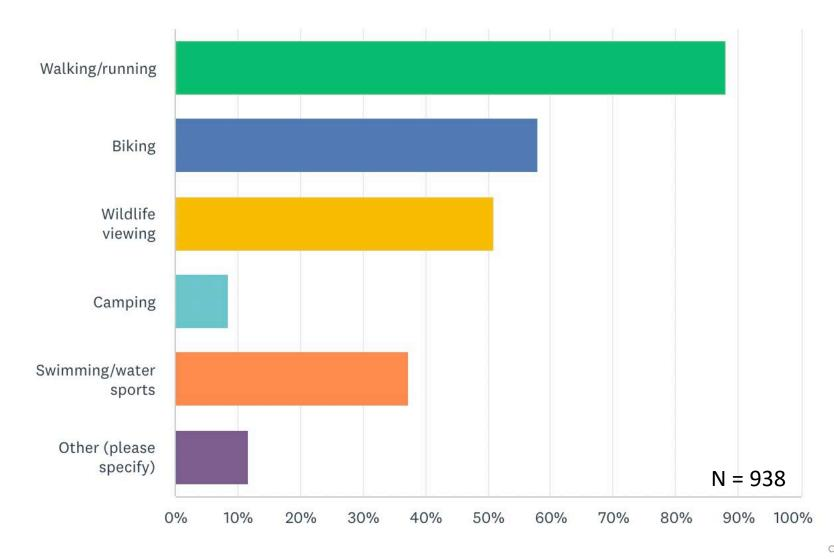
RU.D. CHELAN COUNTY

Q2: How often do you visit Confluence State Park or the Horan Natural Area?





Q3: What types of activities do you do in these park areas? (Select all that apply)





Q4: Overview of the proposed Confluence Parkway alignment, including the area to run parallel to Wenatchee Confluence State Park.





Q5: Proposed alignment of the Confluence Parkway and Apple Capital Recreation Loop Trail within the Wenatchee Confluence State Park and the Horan Natural Area.





Q6: Proposed Apple Capital Recreation Loop Trail modification, moving off Hawley Street to an area along the southern border of the Horan Natural Area.





Q7: Proposed Apple Capital Recreation Loop Trail boardwalk at a "pinch point" location where space for both the Confluence Parkway and Loop Trail is tight.

The proposal includes a sound wall (4-feet) and lowered trail (4-foot grade difference) to create an approx. 8 ft high barrier to minimize noise and aesthetics impacts.





Q8: Proposed "combined" Confluence Parkway and pedestrian bridge (increasing from 8 feet wide to 16 feet wide) crossing the Wenatchee River, east of the historic railway bridge. The existing pedestrian bridge is proposed for removal as part of this design.





Q9: Proposed exchange of nearly 6 acres of land to accommodate the Confluence Parkway alignment, including land removed from the park boundary along the railroad and nearly equivalent amount of land replaced to the park along the southern border of the Horan Natural Area.



Q10: What other types of design features would you like to see on the trail?

- Interpretive signage
- Bathrooms
- Bike racks
- River access
- Lighting/safety enhancements
- Addressing homelessness/drug use

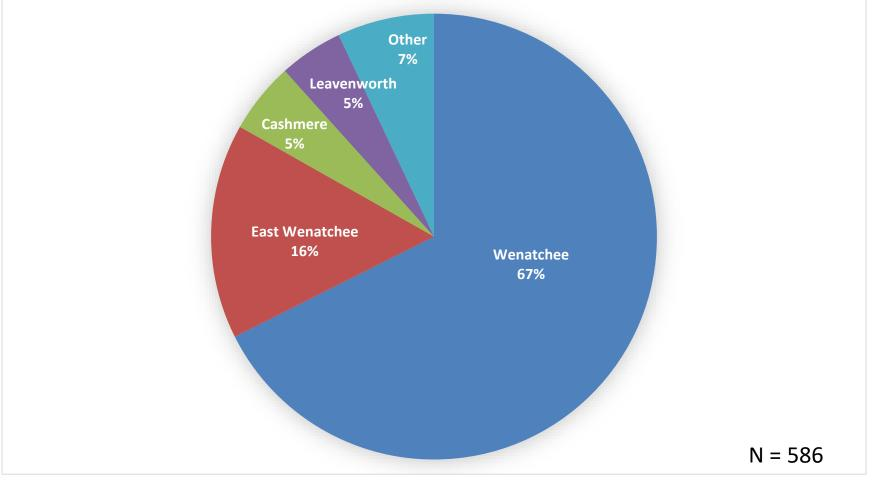


Q11: Do you have any other comments you would like to share with the PUD Board of Commissioners?

- Both support and concerns
- Noise
- Interest in higher barriers
- Wildlife/ecosystem impacts
- Positive reactions to moving trail off Hawley St.
- Appreciation for viewing/rest areas
- Safety issues



Reporting Respondents by Zip Code





Next Steps

Questions and comments

Information requests

Additional mitigation and safety measures to explore with City

