## Bitterman, Deborah

From: Sent: To: Cc: Subject:	Frantz, Waikele M. Friday, March 15, 2013 3:04 PM 'Pat Irle'; Charlie McKinney Smith, Michelle; Sokolowski, Rosana; Bitterman, Deborah Final 2013 GAPs
P.O. Box	PUBLIC UTILITY DISTRICT NO. 1 of CHELAN COUNTY 1231, Wenatchee, WA 98807-1231 • 327 N. Wenatchee Ave., Wenatchee, WA 98801 (509) 663-8121 • Toll free 1-888-663-8121 • <u>www.chelanpud.org</u>
To:	Pat Irle, Washington Department of Ecology Charlie McKinney, Washington Department of Ecology
From:	Waikele Frantz, Environmental Permit Coordinator Public Utility District No. 1 of Chelan County (Chelan PUD)
Re: Project No.	Rocky Reach Hydroelectric Project No. 2145 and Rock Island Hydroelectric 943 Final 2013 Total Dissolved Gas Abatement Plans

Thank you for your comments on the DRAFT 2013 Gas Abatement Plans. The comments you provided have been incorporated into the plans and/or addressed in the Response to Comments (Appendix F for Rocky Reach and Appendix E for Rock Island).

Please find the FINAL GAPs attached.

Thank you, Waikele Frantz 509-661-4627

## ROCK ISLAND HYDROELECTRIC PROJECT FERC No. 943

## 2013

# TOTAL DISSOLVED GAS ABATEMENT PLAN FINAL



Prepared by:

Waikele Frantz Public Utility District No. 1 of Chelan County Wenatchee, WA 98801

March 15, 2013

## **TABLE OF CONTENTS**

Executive Summary	
1. INTRODUCTION	
1.1 Project Description	3
1.2 River Flows	6
<b>1.3 Regulatory Framework</b> 1.3.1 Total Dissolved Gas Standards	<b>6</b>
<ul><li>1.3.2 Fish-Spill Season</li><li>1.3.3 Incoming Total Dissolved Gas Levels</li><li>1.3.4 Flood Flows - 7Q10</li></ul>	7
1.3.5 Total Dissolved Gas Total Maximum Daily Load	7
<b>1.4 Project Operations</b> 1.4.1 Habitat Conservation Plan	
1.4.3 Other International and Regional Agreements 1.4.4 Spill Operations	9
1.5 Spill and Total Dissolved Gas Compliance - Previous Year (2012)	12
1.5.1 TDG Compliance 2012 1.5.2 TDG Activities Implemented 2012	
1.5.3 TDG Activities Implemented 2012	
2. Proposed 2013 Action Plan to Achieve TDG standards	
2.1 Operational TDG Abatement Measures	
2.2 Proposed Structural TDG Abatement Measures and Technologies	
3. Physical and biological Monitoring and Quality Assurance	
<ul> <li>3.1 Fixed-Site Monitoring Stations for TDG</li></ul>	
3.2 Quality Assurance	20
3.3 Biological (Gas Bubble Trauma) Monitoring Plan	
4. TDG Compliance Reporting Methods	
4.1 Water Quality Web-Site	21
4.2 Notifications	21
4.3 Annual Report	21
5. Updates to the Gas Abatement Plan	
6. Conclusions	

## **LIST OF FIGURES**

Figure 1 Location of the Rock Island Project on the Columbia River	5
Figure 2 Location of forebay fixed monitoring station at the Rock Island Project	18
Figure 3 Location of the tailrace fixed monitoring station at the Rock Island Project	.19

## LIST OF TABLES

Table 1	Comparison of 10-yr average flows to 2012 flows at the Rock Island Project
Table 2	Summary of Spill and TDG compliance at the Rock Island Project in 2012

## LIST OF APPENDICES

- Appendix A: Rock Island Habitat Conservation Plan
- Appendix B: 2013 Rock Island TDG Operational Plan
- Appendix C: 2010 Quality Assurance Project Plan Rocky Reach Water Quality Monitoring and Reporting
- Appendix D: 2012 Gas Abatement Annual Report
- Appendix E: Response to Comments

#### **EXECUTIVE SUMMARY**

This Total Dissolved Gas Abatement Plan (GAP) is being submitted to the Washington State Department of Ecology (Ecology) as required by Washington Administrative Code (WAC) 173-201A-200. This section of the WAC allows Ecology to temporarily adjust TDG criteria to aid fish<sup>1</sup>passage past hydroelectric dams when consistent with an Ecology-approved gas abatement plan. Chelan County Public Utility District No.1 (Chelan PUD) has prepared this annual GAP to provide an overview of operational implementation actions Chelan PUD will take at the Project during 2013 to meet TDG requirements, while ensuring the fish passage requirements are met as set forth in the Rock Island Habitat Conservation Plan (HCP) and Anadromous Fish Agreement. This GAP includes plans for physical and biological monitoring and is accompanied by the fisheries management plan (HCP), TDG Operational Plan, the Quality Assurance Project Plan for Rocky Reach Water Quality Monitoring and Reporting, and the Gas Abatement Annual Report.

Washington State water quality standards provide for a temporary exemption for elevated TDG levels to allow increased fish passage without causing more harm to fish populations than caused by turbine fish passage. Washington state water quality standards provide different standards for total dissolved gas (TDG) during the non-fish and fish-spill seasons to aid fish passage. In the 401 certification for the Rocky Reach project, the non-fish spill season is defined as September 1 through March 31 and the fish-spill season is April 1 through August 31. Chelan PUD assumes these dates apply to Rock Island Dam as well. The following special fish passage exemptions for the Snake and Columbia Rivers apply when spilling water at dams is necessary to aid fish passage:

- TDG must not exceed an average of 115% as measured in the forebay of the next downstream dams and must not exceed an average of 120% as measured in the tailraces of each dam (these averages are measured as an average of the twelve highest consecutive hourly readings in any one day, relative to atmospheric pressure).
- A maximum TDG one hour average of 125% must not be exceeded during spill for fish passage.

The goal of the Rock Island Total Dissolved Gas Abatement Plan (GAP) is to implement measures to achieve compliance with the Washington state water quality standards for TDG in the Columbia River at the Project while continuing to meet the fish passage and survival standards set forth in the Rock Island HCP and Anadromous Fish Agreement. These plans are provided as Appendix A.

<sup>&</sup>lt;sup>1</sup> Unless otherwise noted "fish" refers to downstream migrating juveniles.

To meet the above stated goal, Chelan PUD plans to implement the following applicable operational measures:

- 1. Minimizing voluntary spill.
- 2. During fish passage, managing voluntary spill levels in real time in an effort to continue meeting TDG numeric criteria, using the TDG Operational Plan (Appendix B).
- 3. Minimizing spill, to the extent practicable, by scheduling maintenance based on predicted flows.
- 4. Avoiding spill by continuing to participate in the Hourly Coordination Agreement, or any successor agreement to which Chelan PUD is a party, to the extent it reduces TDG.
- 5. Maximizing powerhouse discharge as appropriate up to hydraulic capacity.

Additionally, Chelan PUD proposes to implement the following measures:

- 1. Consult with Ecology if there are any non-routine operational changes that may affect TDG.
- Monitor for TDG at Chelan PUD's fixed-site monitoring stations. TDG data will be collected on an hourly basis throughout the year and will be reported to U.S. Army Corps of Engineers Reservoir Control Center's website.
- Prepare an annual report summarizing Chelan PUD's flow, TDG, GBT monitoring, and fish (could include juvenile and adult) study results, and, in accordance with the previous (2012) GAP, submit to Ecology by December 31.

## **1. INTRODUCTION**

Public Utility District No. 1 of Chelan County (Chelan PUD) owns and operates the Rock Island Hydroelectric Project (Project), located on the Columbia River approximately 12 miles downstream of the city of Wenatchee (Figure 1). The Project is licensed as Project No. 943 by the Federal Energy Regulatory Commission (FERC).

This GAP is being submitted to Ecology as a condition of the 2006 Special Fish Passage Exemption (WAC 173-201A-200(1)(f)). Chelan PUD respectfully submits this GAP with the goal of receiving a temporary exemption for TDG commencing with the 2013 fish<sup>2</sup> spill season. This GAP provides details associated with proposed 2013 operations and activities to achieve TDG standards, a review of any proposed structural TDG abatement measures and technologies, and physical and biological monitoring plans.

A 401 Water Quality Certification (Rocky Reach 401) for the operation of Chelan PUD's Rocky Reach Hydroelectric Project was issued by the WDOE on March 17, 2006. The 2013 Rock Island TDG monitoring and reporting will be conducted in a manner consistent with the TDG and Gas Abatement monitoring and reporting requirements within the Rocky Reach 401.

## **1.1 Project Description**

Rock Island Project is owned and operated by Chelan PUD. The structure is 3,800 ft. in length and is constructed from reinforced concrete. The dam is located at Columbia River mile 453.4, about 12 miles downstream from the city of Wenatchee. The project contains a reservoir extending 21 miles upriver to the tailrace of Rocky Reach Dam and covers 3,300 acres. The Rock Island Project has no significant water storage capabilities. The normal maximum reservoir elevation of Rock Island Project is 613 ft. with a tailrace elevation of 572 ft. and a head of 41 ft. The project discharges into a reservoir ponded by Wanapum Dam located 37.6 miles downstream.

The project consists of two powerhouses. Powerhouse 1 is located on the east bank of the project at a 45degree angle from the bank. The powerhouse consists of 10 vertical shaft turbines with a rated output of 212 MW. Powerhouse 2 is located on the west bank and is 470 ft. wide, housing eight horizontal shaft

<sup>&</sup>lt;sup>2</sup> Unless otherwise noted in this plan, "fish" refers to downstream migrating juveniles.

turbines with a rated power output of 410 MW. The combined hydraulic capacity of both powerhouses is 220 kcfs.

The project configuration includes a spillway of 32 bays with a total length of 1,184 ft. Gates are separated by a middle upstream migrating adult fish ladder (located at bay 15) that divides the spillway into east and west sections. The west (Chelan County side) spillway consists of seven deep bays and ten shallow bays, and the east (Douglas County side) spillway consists of six deep bays and eight shallow bays. Each spillway has two or three crest gates, which are stacked one on top of the other. The crest gates are 30 ft. wide and either 11 or 22 ft. high. The larger crest gates are positioned closest to the water surface, and when fully raised, spill approximately 10 kcfs.

The deep bays have a sill elevation of 559-ft. (USGS), which is about 13 ft. below the average tailwater elevation of 572 ft. (USGS). The shallow bays have a sill elevation of 581.5 ft. (USGS), which is about 9.5 ft. above the average tailwater elevation.

The focus of juvenile fish bypass at Rock Island Dam has been directed towards optimizing the efficiency of fish passage via spill. To achieve this, nine of the thirty-two spill bays have had their spill gates modified to provide surface spill. Surface spill was accomplished by putting notches in the upper sections of the spill gates. Six of the nine gates have notches that are 8 feet wide by 17 feet deep and can spill up to 2,500 cfs. The remaining gates have notches that are smaller and pass less volume (approximately 1,850 cfs). The total amount of water that can be passed through the notched gates is approximately 21,000 cfs. Three of the modified gates have had further modification and now have a "over-under" design which enables surface flow attraction and delivers water in the tailrace towards the surface, thus reducing the uptake of atmospheric gases.

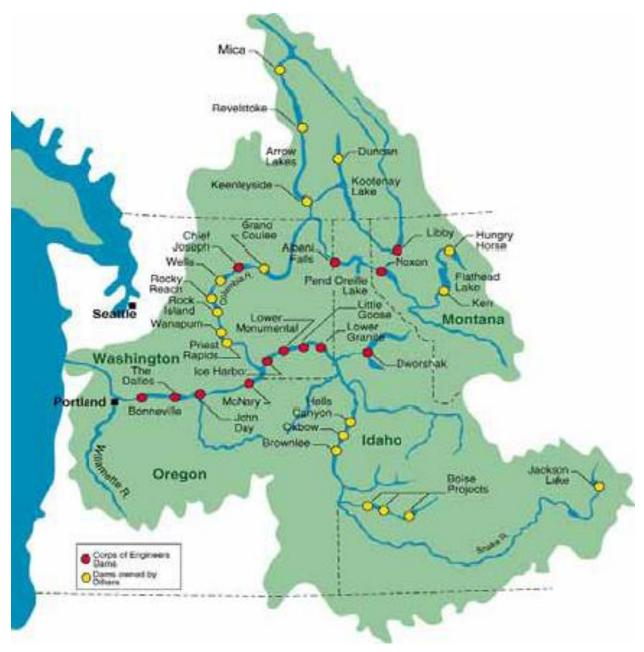


Figure 1. Location of Rock Island Hydroelectric Project on the Columbia River.

#### **1.2 River Flows**

The climate of the Columbia Basin in eastern Oregon, Washington and British Columbia is best described as desert. The major portion of the precipitation experienced within the basin falls in the form of snow during the period of November through March of each year. Runoff usually occurs from mid-April through July, with the historical peak occurring during the month of June. Storage dams in the U.S. and Canada capture spring and summer high flows to hold for release in the winter months. A comparison of the 10-year average flows to 2012 flows at the Rock Island Project is shown below.

Season	10-yr ave flows (2002-2011)	2012 flows	% of 10-yr average
<b>Spring</b> (4/1-5/27)	128.1 kcfs	195.1 kcfs	152.3%
Summer (5/28-8/31)	140.4 kcfs	217.8 kcfs	155.2%

Table 1. Comparison of 10-yr average flows to 2012 flows at the Rock Island Project.

#### **1.3 Regulatory Framework**

#### 1.3.1 Total Dissolved Gas Standards

The Washington State water quality numeric criteria for TDG (WAC 173-201A-200(1)(f)) address standards for the surface waters of Washington State. Under the water quality standards (WQS), TDG shall not exceed 110 percent at any point of measurement in any state water body. However, the TDG criteria may be adjusted to aid fish passage over hydroelectric dams when consistent with an Ecology-approved gas abatement plan. This plan must be accompanied by fisheries management and physical and biological monitoring plans. Ecology may approve, on a per application basis, a temporary exemption to the TDG standard (110 percent) to allow spill for juvenile fish passage on the Columbia and Snake rivers (WAC 173-201A-200(1)(f)(ii)). On the Columbia and Snake rivers there are three separate standards with regard to the TDG exemption. First, in the tailrace of a dam, TDG shall not exceed 125 percent as measured in any one-hour period. Further, TDG shall not exceed 120 percent in the tailrace of a dam and shall not exceed 115 percent in the forebay of the next dam downstream as measured as an average of the 12 highest consecutive (12C-High) hourly readings in any one day (24-hour period). The increased levels of spill resulting in elevated TDG levels are intended to allow increased fish passage without causing more harm to fish populations than caused by turbine fish passage. This TDG exemption provided by Ecology is based on a risk analysis study conducted by the National Marine Fisheries Service (NMFS 2000).

#### 1.3.2 Fish-Spill Season

Section 5.4.2 of the Rocky Reach 401 Certification defines the fish-spill season as April 1 through August 31 of each year. Non-fish spill season is defined as September 1 through March 31. Chelan PUD has assumed these dates also apply to Rock Island Dam.

#### 1.3.3 Incoming Total Dissolved Gas Levels

During the fish passage season, TDG concentrations in the Rock Island Project forebay are primarily determined by the upstream water management activities of upstream dams.

#### 1.3.4 Flood Flows - 7Q10

WAC 173-201A-200(f)(i) states that the water quality criteria for TDG shall not apply when the stream flow exceeds the seven-day, ten-year frequency flood stage. The 7Q10 flood flow for the Rock Island Project was calculated to be 264 kcfs.

#### 1.3.5 Total Dissolved Gas Total Maximum Daily Load

In 2004, WDOE established a TDG Total Maximum Daily Load (TMDL) for the mid-Columbia River which set TDG allocations for each dam (WDOE 2004). Since special criteria have been established in Washington for "voluntary" spills for downstream migrating juvenile fish passage under an approved plan, the TMDL sets TDG loading capacities and allocations for the Mid-Columbia River and Lake Roosevelt, both in terms of percent saturation for fish passage and excess pressure above ambient for non-fish passage. Allocations are specified for each dam and for upstream boundaries. Fish passage allocations must be met at fixed monitoring stations. Non-fish passage allocations must be met in all locations, except for an area below each dam (other than Grand Coulee) from the spillway downstream to the end of the aerated zone. Attainment of allocations will be assessed at monitoring sites in each dam's forebay and tailrace and at the upstream boundaries.

## **1.4 Project Operations**

The project is an integral part of the seven-dam Mid-Columbia River Hydroelectric System (Grand Coulee to Priest Rapids). Each of the seven dams is operated in accordance with the terms of the Mid-Columbia Hourly Coordination Agreement (HCA), which seeks to coordinate operations for all of the mid-Columbia projects for the best use of flows for generation and to meet fishery (juvenile and adult) and other environmental resource needs.

Under the Hourly Coordination Agreement, power operations are coordinated to meet daily load requirements through the assignment of "coordinated generation" through Central Control hosted at the Public Utility District No. 2 of Grant County (Grant PUD). Automatic control logic is used to maintain pre-set reservoir levels in order to meet load requirements and minimize involuntary spill. These pre-set reservoir levels are maintained at each project through management of a positive or negative "bias" which assigns a project more or less generation depending on whether the reservoir elevation should be increased or decreased in order to maximize system benefits and minimize involuntary spill.

In addition to the HCA discussed above, the Project operates within the constraints of its FERC regulatory and license requirements, as well as the plans and agreements discussed below.

#### 1.4.1 Habitat Conservation Plan

In 2004, the FERC amended the existing license to include the Anadromous Fish Agreement and HCP for the Rock Island Project. The HCP is a programmatic approach developed by Chelan PUD and the fishery agencies and tribes for reducing and eliminating the effects of the Rock Island Project on salmon and steelhead.

The Rock Island HCP (RI HCP) serves as the foundation for the fisheries management plan at Rock Island Dam. It fundamentally describes a 100% No Net Impact (NNI) concept with necessary outcomes required for mainstem passage, habitat improvement and protection, and hatchery programming. All measures proposed in the HCP are intended to minimize and mitigate impacts to the Plan species, to the "maximum extent practicable" as required by the Endangered Species Act. Plan species include: Upper Columbia River (UCR) steelhead, UCR yearling spring Chinook, UCR subyearling summer/fall Chinook, Okanogan River sockeye, and coho salmon. The RI HCP provides for optional tools Chelan PUD may implement to aid in juvenile fish passage past the Project, including, but limited to, spill and powerhouse operations. Chelan PUD implements these tools to aid in juvenile fish passage as necessary to ensure success toward NNI.

HCP Phase III (Standards Achieved) has been met for all spring migrants (spring/yearling Chinook, steelhead, and sockeye) at Rock Island under 10% spill operations.

#### 1.4.3 Other International and Regional Agreements

The Columbia River is managed, and the Project is operated, for fish (juvenile and adult) habitat and flow by the following international and regional agreements:

- <u>Columbia River Treaty</u>: An agreement between Canada and the United States in which Canada has agreed to provide storage for improving flow in the Columbia River to maximize power and flood control.
- <u>Pacific Northwest Coordination Agreement:</u> An agreement among the U.S. Bureau of Reclamation (USBR), the Bonneville Power Administration (BPA), the U.S. Army Corps of Engineers (Corps), and 15 public and private generating utilities to maximize usable hydroelectric energy. Chelan PUD is a member of this agreement.
- <u>Mid-Columbia Hourly Coordination Agreement</u>: An agreement whereby the mid-Columbia PUDs (Chelan, Douglas, and Grant), the Corps, the USBR, and BPA coordinate operations in order to maximize the output of hydroelectric power. Effects have included reducing forebay elevation fluctuations and spill.
- <u>The Federal Columbia River Power System (FCRPS) Biological Opinion</u>, by NOAA Fisheries, applies to actions by the Corps, the USBR, and BPA for impacts on Endangered Species Act (ESA)-listed salmon and steelhead on the Columbia River system. A Technical Management Team sets flow releases and other operations of the FCRPS that determines the daily and weekly flows that will pass through the Project.
- <u>Hanford Reach Fall Chinook Protection Program Agreement:</u> The three mid-Columbia PUDs, NOAA Fisheries, Washington Department of Fish and Wildlife (WDFW), U.S. Fish and Wildlife Service (USFWS), Confederated Tribes of the Colville Indian Reservation, and BPA have agreed to river flow management actions to support Grant PUD's effort the manage flow in the Hanford Reach to protect fall Chinook salmon redds and pre-emergent fry during the spawning to emergence periods (typically October to May).

## 1.4.4 Spill Operations

It is recognized that achieving regulatory TDG levels may not be possible during spill associated with large flood (7Q10) events. However, at Rock Island Dam it may be possible to achieve current regulatory TDG levels during releases for fish bypass and up to the 7Q10 flows (264 kcfs) by selective operation of spillway bays. The Rock Island Project is unique due to the diversity of variations in how flow is released, which may assist in the development of spill scenarios that could result in a reduction of gas in the tailrace.

There are basically six main scenarios that may result in spill at Rock Island Dam. These are, but are not limited to:

*Fish Spill* - As part of the Rock Island HCP, Chelan PUD is required to meet survival standards for fish migrating through the projects. Juvenile dam passage survival is a key component of project survival. At Rock Island, spill is still the preferred method of moving fish past the project, with most of the spill being passed through the modified "notched" spill gates. Results of survival studies conducted at Rock Island have enabled Chelan PUD to reduce voluntary (fish) spill in the spring from 20% of the daily average flow to 10% of the daily average flow. Summer spill at Rock Island remains at 20% of the daily average flow. This summer spill was level was set by the HCP in 2002 and will remain at 20% until such time Chelan PUD is able to test survival of subyearling (summer) Chinook. To date, Chelan PUD has not been able to test survival due to tag technology limitations and uncertainties regarding the life history (migration behavior) of subyearling Chinook. The 20% spill level must be maintained until tag technology becomes available that will enable us to accurately measure survival at the current spill level.

<u>Spring Fish Spill Operations-</u> HCP Phase III (Standards Achieved) has been met for all spring migrants (spring/yearling Chinook, steelhead, and sockeye) at Rock Island under 10% spill operations. Chelan PUD will continue spilling 10% through the spring migration. Spring fish spill will begin no later than April 17 and will continue until the end of the spring outmigration (95% passage point), and subyearling Chinook have arrived at the Project.

<u>Summer Fish Spill Operations-</u> Summer spill at Rock Island for subyearling Chinook will be 20% of day average flow over 95% of the summer outmigration. Summer spill will commence after the completion of spring spill. Summer spill for subyearling Chinook generally ends no later than August 15 when 95% of the migration of subyearling Chinook has passed the project.

Due to tag technology limitations and uncertainties regarding their life history (outmigration behavior) no survival studies for subyearling Chinook have been conducted since 2004, nor are any planned at this time.

Additional information about the HCP standards, including annual progress reports are included in Appendix A of this GAP.

*Flow in Excess of Hydraulic Capacity* - The minimal storage and limited hydraulic capacity of the project occasionally force Chelan PUD to spill water past the project. This spill is required to maintain headwater elevations within the limits set by the project's Federal Energy Regulatory Commission license, to prevent overtopping of the project, and to maintain optimum operational conditions. With this type of release, flows up to, and in excess of the 7Q10 flood flows (264 kcfs) can be accommodated. To reduce negative impacts of flow in excess of hydraulic capacity Chelan PUD completed and implemented a TDG Operational Plan. This plan is attached as Appendix B. Chelan PUD anticipates implementation of the TDG Operational Plan to be an operational function, requiring no structural modification to the Project.

<u>Plant Load Rejection Spill -</u> This type of spill occurs when the plant is forced off line by an electrical fault, which trips breakers, or any activity forcing the units off line. This is an emergency situation and generally requires emergency spill. When the units cannot pass flow, the flow must be passed by other means, such as spill, to avoid overtopping the dam. During emergency spill, Chelan PUD will implement the TDG Operational Plan. This plan is attached as Appendix B.

<u>Immediate Replacement Spill -</u> Immediate replacement spill is used to manage TDG levels throughout the Columbia River basin. The Technical Management Team (including NMFS, US Army Corps of Engineers, and Bonneville Power Administration) manages this spill. Immediate replacement spill occurs when TDG levels are significantly higher in one river reach than they are in another reach. To balance the TDG levels throughout the basin, spill is reduced and generation increased in the reach with high TDG levels and the energy is transferred to reaches with lower TDG levels where spill is increased. The result is higher generation in the reaches with high TDG levels, increased spill in reaches with lower TDG levels, and equal distribution of TDG levels throughout the basin.

To control TDG levels that may result from immediate replacement spill, Chelan PUD will implement the TDG Operational Plan (Appendix B).

<u>Maintenance Spill -</u> Maintenance spill is utilized for any maintenance activity that requires spill to assess the routine operation of individual spillways and turbine units. These activities include forebay debris flushing, checking gate operation, gate maintenance, and all other maintenance that would require spill. The Federal Energy Regulatory Commission requires that all spillway gates be operated once per year. This operation requires a minimal amount of spill for a short duration annually and is generally accomplished in conjunction with fish passage spill operations. To control TDG levels that may result from maintenance spill, Chelan PUD will implement the TDG Operational Plan (Appendix B). Chelan PUD anticipates implementation of the TDG Operational Plan to be an operational function, requiring no structural modification to the Project.

<u>Error in Communication Spill -</u> Error in communication with the U.S. Army Corps Reservoir Control Center, including computer malfunctions or human error in transmitting proper data, can contribute to spill. Hourly coordination between hydroelectric projects on the river minimizes this type of spill, but it does occur occasionally.

To control TDG levels that may result from error in communication spill, Chelan PUD will implement the TDG Operational Plan (Appendix B). Chelan PUD anticipates implementation of the TDG Operational Plan to be an operational function, requiring no structural modification to the Project.

<u>Reduced Generation Spill</u> – Reduced electric demand on the system can, at times, result in the need to spill water at run-of-the river projects such as Rock Island. Hourly coordination between hydroelectric projects on the river can minimize this type of spill, but it does occur.

To control TDG levels that may result from reduced generation spill, Chelan PUD will implement the TDG Operational Plan (Appendix B), when possible. Chelan PUD anticipates implementation of the TDG Operational Plan to be an operational function, requiring no structural modification to the Project.

## 1.5 Spill and Total Dissolved Gas Compliance - Previous Year (2012)

## 1.5.1 TDG Compliance 2012

#### Tailrace 120% Standard

TDG data was collected on 148 days during the 2012 fish spill season in the Rock Island tailrace. However, of those 148 days 30 were omitted from the data set used for determination of compliance due to flows exceeding the 7Q10 flows..Of the remaining 118 days when flows were below the 7Q10 flow, the tailrace 12C-High TDG exceeded 120% **on 40 days**.

Compliance with this standard was 66%.

## Tailrace 125% Standard

Total hours of TDG data collected during the 2012 fish spill season in the Rock Island tailrace equaled 3,515. Of these 3,515 hours; however, 692 hours were omitted from the data set due to flows in exceedance of the 7Q10 flow. Of the remaining 2,823 hours when flows were below the 7Q10 flow hourly tailrace TDG levels exceeded 125% for **181 hours.** Compliance with this standard was 93.6%.

## Downstream (Wanapum) Forebay 115% Standard

TDG data was collected on 153 days during the 2012 fish spill season in the Wanapum forebay. However, of those 153 days 90 were omitted from the data set used for determination of compliance due to flows exceeding the 7Q10 flows or upstream forebay 12C-High TDG exceeding 115% .Of the remaining 63 days when flows were below the 7Q10 flow and the upstream forebay 12C-High TDG was below 115%, the Wanapum forebay 12C-High TDG exceeded 115% on 24 days. Compliance with this standard was 62%.

Table 2. Summarv	of Spill and TD	G Compliance at the	e Rock Island Project in 2012
	or opin and 12	0 00mpmm.00 m m	

Monitoring Dates	% Spill (includes voluntary and involuntary)	Average Daily Spill Volume (kcfs)	% Compliance with 120% Tailrace Standard	% Compliance with 125% Tailrace Standard	% Compliance with 115% Downstream Forebay TDG Standard
4/1 - 8/31	18.2	42.1	66	93.6	62

## 1.5.2 TDG Activities Implemented 2012

In 2012 Chelan PUD implemented five actions to minimize voluntary and involuntary spill at Rock Island in order to meet TDG water quality standards. The primary operational action to reduce spill at the Rock Island Project was the implementation of the operational spill programs and the ability to minimize spill through success of survival studies. These efforts included:

- Minimizing voluntary spill.
- During fish passage, managing voluntary spill levels in real time to meet TDG numeric criteria.
- Minimizing spill, to the extent practicable, by scheduling maintenance based on predicted flows.
- Avoiding spill by continuing to participate in the Hourly Coordination Agreement.
- Maximizing powerhouse discharge as appropriate up to hydraulic capacity.

## 1.5.3 TDG Structural Measures Implemented in 2012

No structural gas abatement measures were proposed or constructed in 2012. However, Chelan PUD continues to utilize the over/under gates that were installed in 2007 to reduce TDG generation at the Project.

## 2. PROPOSED 2013 ACTION PLAN TO ACHIEVE TDG STANDARDS

The following sections describe TDG abatement measures proposed for implementation during 2013 to achieve compliance with TDG water quality standards.

## **2.1 Operational TDG Abatement Measures**

Chelan PUD will manage spill toward meeting water quality criteria for TDG during all flows below 7Q10 levels, but only to the extent consistent with meeting the passage and survival standards sets forth in the HCP and associated Anadromous Fish Agreement. During the 2013 fish spill season, Chelan PUD proposes to use a combination of the following measures as needed to meet water quality criteria for TDG:

#### 1. Minimize voluntary spill

Success of the survival studies have allowed Chelan PUD to reduce spring spill required for fish passage.

#### 2. Manage voluntary spill in real time

During fish passage, manage voluntary spill levels in real time in an effort to continue meeting TDG numeric criteria,

#### 3. Minimize involuntary spill

Minimize involuntary spill, to the extent practicable, by scheduling maintenance based on predicted flows.

#### 4. Participate in Hourly Coordination Agreement

Chelan PUD endeavors to avoid involuntary spill by continuing to participate in the Hourly Coordination Agreement, or any successor agreement to which Chelan PUD is a party, to the extent it reduces TDG.

## 5. Maximize powerhouse discharge as appropriate up to hydraulic capacity

Operational and structural changes that may affect TDG must be subject to review and approval by Ecology during the design and development phase to assure that such changes incorporate consideration of TDG abatement, when appropriate.

## 2.2 Proposed Structural TDG Abatement Measures and Technologies

No structural gas abatement measures are planned at the Rock Island Project in 2013. Chelan PUD will continue to monitor and investigate the feasibility of implementing new technologies as they become available.

#### **3. PHYSICAL AND BIOLOGICAL MONITORING AND QUALITY ASSURANCE**

The following sections describe Chelan PUD's TDG compliance monitoring program. The program includes a fixed-site monitoring program and a quality assurance protection plan.

#### 3.1 Fixed-Site Monitoring Stations for TDG

Chelan PUD currently maintains two fixed monitoring stations (FMS) at the Rock Island Project to monitor hourly TDG levels annually from April through August. The fixed monitoring stations are installed to a depth of approximately 15 feet. This depth varies as the forebay and tailrace river elevations fluctuate with river flows. This depth variation is not expected to affect the accuracy of the TDG readings because the instruments are located below the depth where gas bubbles form on the membrane and are deep enough in the water column to not be affected by near surface temperature gradients.

The Rock Island forebay fixed monitoring station (Figure 2) is affixed to the project, located on the west side of the river, near the right bank fishway and Powerhouse 2, approximately 70 feet from the shore. The standpipe is installed to a depth of approximately 15 feet, though this depth varies as the forebay river elevation fluctuates with river flows and project operations. The site was chosen based on accessibility and is thought be representative of forebay TDG because water is as well mixed and flow is as constant as at any other location in the forebay. The tailrace fixed monitoring station (Figure 3) is located approximately 1.5 mile downstream of the dam on the eastern shoreline. The instrument is deployed on a cable into the river to a depth of approximately 15 feet, though this depth varies as the tailrace elevation fluctuates with river flows and project operations.

Chelan PUD will enter into a Professional Services Agreement with Columbia Basin Environmental (CBE) to perform calibrations and equipment maintenance during the 2013 monitoring season. Calibration and equipment maintenance will be conducted monthly during the fish spill season, and every other month during the non-fish spill season. It is anticipated at this time that Chelan PUD will continue to contract with CBE into the future. QA/QC measures will be accomplished through training in instrument maintenance, operation, and factory prescribed calibration methods. A detailed log will be maintained for all work done on the monitoring equipment, including monthly maintenance, calibration, exchange of instruments, and any other pertinent information. Redundant measurements with a mobile instrument to verify the accuracy of the in-situ instruments will be conducted during the calibrations.

#### 3.1.1 Fish Spill Season (April 1 – August 31)

TDG measurements will be recorded throughout the fish spill season at 15-minute intervals, enabling plant operators to adjust spill volumes to maintain gas levels to prevent exceedances of the TDG criteria. These 15-minute intervals will be averaged into hourly readings for use in compiling daily and 12-hour averages. Beginning on April 1 all hourly data will be forwarded to Chelan PUD headquarters building and then onto the US Army Corps of Engineers Reservoir Control Center (http://www.nwd-wc.usace.army.mil/report/tdg.htm) where the data is currently posted on a nearly hourly basis.

#### 3.1.2 Non-Fish Spill Season (September 1 – March 31)

TDG measurements will also be recorded throughout the non-fish spill season at 15-minute intervals. These 15-minute intervals will be averaged into hourly readings for use in determining daily high TDG levels. All hourly data will be forwarded to Chelan PUD headquarters building and then onto the US Army Corps of Engineers Reservoir Control Center (<u>http://www.nwd-wc.usace.army.mil/report/tdg.htm</u>) where the data is currently posted on a nearly hourly basis.



Figure 2. Location of forebay fixed monitoring station at Rock Island Hydroelectric Project.




Figure 3. Location of tailrace fixed monitoring station below Rock Island Hydroelectric Project.

## 3.2 Quality Assurance

Chelan PUD has developed its QA/QC protocols following established protocols by other resource agencies conducting similar monitoring programs, such as the USGS, U.S. Army Corps of Engineers, and other mid-Columbia River Dam operators, as well as HydroLab Corporation's recommendations. These QA/QC protocols are included in Chelan PUD's QAPP (Appendix D) per Section 5.7.2 of the Rocky Reach 401.

## 3.3 Biological (Gas Bubble Trauma) Monitoring Plan

Chelan PUD, in conjunction with the Fish Passage Center (FPC), will continue to conduct (GBT) monitoring at the Rock Island Bypass Trap. Random samples of 100 spring chinook, steelhead and subyearling chinook will be examined two days per week during the sampling season (April 1<sup>st</sup> to August 31<sup>st</sup>). Examinations for GBT symptoms will follow a standardized FPC protocol. The results of this monitoring effort will be included in the annual report (see Section 4.3 below). Though not required by the Rocky Reach 401 Certification, GBT data collected at Rock Island will be useful for the Rocky Reach Year 5 Determination of Compliance (see Section 4.4 below).

## 4. TDG COMPLIANCE REPORTING METHODS

## 4.1 Water Quality Web-Site

TDG information will be made available to the public via Chelan PUD's website, as close to the time of occurrence as technologically feasible. Chelan PUD will add a link to the website to direct the public to the U. S Army Corps of Engineers Reservoir Control Center

(<u>http://www.nwd-wc.usace.army.mil/report/tdg.htm</u>), where the data is currently posted on a nearly hourly basis.

## 4.2 Notifications

Chelan PUD shall notify Ecology, Central Regional Office, Water Quality Program within 48 hours (either before or after) of any TDG spill; this includes the start of spill for fish, as defined in Section 1.2.1 above, and any deviation from the TDG Operational Plan or the fish spill plan that adversely affects TDG levels. This notification may be either electronic or by letter.

## 4.3 Annual Report

Chelan PUD will provide Ecology with a draft TDG annual monitoring report by October 31 of each year for initial review and comment. Chelan PUD will submit the final report by December 31 of that same year. The TDG Annual Monitoring Report will include:

- Flow over the preceding year (cfs over time);
- Spill over the preceding year (cfs and duration);
- Reasons for spill (e.g. for fish, turbine down time);
- TDG levels during spill (hourly)(to include fish spill season and non-fish spill season);
- Summary of exceedances and what was done to correct the exceedances;
- Results of the fish passage efficiency (FPE) studies and survival per the HCP;
- Result of biological monitoring (gas bubble trauma) at Rock Island Bypass Trap (conducted in conjunction with the Fish Passage Center);
- Results of QA/QC implementation

#### 5. UPDATES TO THE GAS ABATEMENT PLAN

Consistent with WAC 173-201A-200(1)(f)(ii), the GAP will be revised annually, to reflect any new or improved information and technologies, and submitted to Ecology for review and approval, by April 1 of the year of implementation.

## **6. CONCLUSIONS**

Pending approval by Ecology, implementation of the measures presented in this 2013 GAP are intended to ensure compliance with the Washington state water quality standards for TDG in the Columbia River at the Rock Island Project during the fish spill season while continuing to meet the fish passage and survival standards set forth in the Rock Island HCP and Anadromous Fish Agreement. This GAP will be updated annually to reflect any changes in implementation schedules, new or improved technologies, or TDG abatement measures.

## **Literature Cited**

- Washington State Department of Ecology (Ecology). 2004. Total Maximum Daily Load for Total Dissolved Gas in the Mid-Columbia River and Lake Roosevelt. Submittal Report. Prepared jointly by the U.S. Environmental Protection Agency and the Washington State Department of Ecology in cooperation with the Spokane Tribe of Indians. Ecology Publication Number 04-03-002. June 2004.
- Washington State Department of Ecology (Ecology). 2006. Section 401 Water Quality Certification for the Rocky Reach Hydroelectric Project. Order# 3155 dated March 17, 2006.

## APPENDIX A

## **Rock Island Habitat Conservation Plan**

The Rock Island Habitat Conservation Plan can be found at: http://www.midcolumbiahcp.org/RI\_HCP.pdf)

## APPENDIX B

2013 Rock Island TDG Operational Plan

## 2013 Rock Island TDG Operational Plan

## During Fish Spill Season (April 1 – August 31)

#### (All spill between these dates is subject to the actions contained in this plan.)

#### Protocol

- 1. If tailrace TDG average is greater than *120% for the 6-hour average* 
  - monitor for 2 hours, re-check 6-hour average
  - if TDG >120% for 6-hr average, shift spill from gate 20 to 27
  - monitor for 2 hours, re-check 6-hour average
  - if TDG >120% for 6-hr average, open gate 20 and close 2 notched gates (closure order is listed below)
  - monitor for 2 hrs; re-check 6-hour average
  - if TDG >120% for 6-hr average, close two more notched gates
  - if after closing gates to control TDG levels, the TDG 1-hr average drops below 118%, reopen notched gates in the reverse order of closure

Order of notched gate closure: 29, 24, 18, 16

- 2. If tailrace TDG is greater than *125% for 1 hr* 
  - follow protocol outlined above, but instead, use one-hour TDG levels of 125% as the metric
  - continue until TDG is less than 125% for 1 hr and until the 6-hr average TDG <120%
- 3. If forebay TDG exceeds 115% for greater than one hour, call Rocky Reach and advise that the RI forebay is out of compliance. Rocky Reach will then reduce spill, but only if the RR forebay TDG is 115% or less. Once RI forebay TDG levels reduce to 113% call RR again so that they may return to previous spill operations.
- 4. If it becomes necessary to implement any further actions to attain TDG compliance, **please contact Steve Hemstrom and Waikele Hampton immediately** so they can determine the next steps to take.

**\*\* Note**: It will not be necessary to monitor for one full hour after re-opening if it appears that TDG is approaching the upper threshold, rather, the procedure will repeat upon reaching the threshold. It is anticipated that in time, the operators will "get a feel" for how much change in TDG will occur as a result of opening or closing gates and it will be possible to hold the TDG around 118% or 119% or so. Once the operators have this down, instead of closing a gate entirely, it may only be necessary to close partially, and visa versa for the opening process.

## **APPENDIX C**

## 2010 Quality Assurance Project Plan Rocky Reach Water Quality Monitoring and Reporting

The 2010 Quality Assurance Project Plan can be found at: <u>http://www.chelanpud.org/departments/licensingCompliance/rr\_implementation/ResourceDocuments/33937.pdf</u>

## APPENDIX D

## 2012 Gas Abatement Annual Report

The 2012 Gas Abatement Annual Report can be found at:

http://www.chelanpud.org/departments/licensingCompliance/rr\_implementation/ResourceDocu ments/39852.pdf

## APPENDIX E

**Response to Comments** 

Response to Comments on the Draft Rock Island Gas Abatement Plan			
Section, Paragraph	Department of Ecology Comment (Provided in email on 2/27.)	Chelan PUD Response	
General	Whenever you mention fish, could you identify whether you mean downstream migrating juveniles or upstream migrating adults?	A footnote has been added at the first use of "fish" in the Executive Summary and Body of the Plan to clarify that "fish" refers to downstream migrating juveniles, unless otherwise noted.	
Section 2.1, 1 <sup>st</sup> paragraph	First paragraph, first sentence – "Chelan PUD will manage spill…only to the extent consistent with meeting passage and survival standards" Ecology would prefer that you describe future efforts that you plan to take to improve compliance with TDG standards.	To be completed after internal discussions. Chelan PUD has talked about exploring a couple ideas, but I need to check on the status of these before adding them to the Response to Comments or the Plan. Please expect a follow up from Chelan PUD on this comment in the next two weeks.	
Appendix B	Protocol 1 – the first sentence refers to TDG exceedances for a 6-hour average. It seems you could significantly improve compliance with the 120% standard by reducing spill sooner.	Though Chelan PUD agrees that improvements to compliance might be made by altering the protocol, it is not certain at this time that improvements could indeed be realized. Therefore, Chelan PUD will discuss internally and analyze existing data to determine if altering the protocol could improve compliance with the 120% standard.	

## ROCKY REACH HYDROELECTRIC PROJECT FERC No. 2145

## 2013

# TOTAL DISSOLVED GAS ABATEMENT PLAN FINAL



Prepared by:

Waikele Frantz Public Utility District No. 1 of Chelan County Wenatchee, WA 98801

March 15, 2013

## **TABLE OF CONTENTS**

Executive Summary	1
1. INTRODUCTION	3
1.1 Project Description	3
1.2 River Flows	6
<ul> <li>1.3 Regulatory Framework</li> <li>1.3.1 Total Dissolved Gas Standards</li> <li>1.3.2 Fish-Spill Season</li> <li>1.3.3 Incoming Total Dissolved Gas Levels</li> <li>1.3.4 Flood Flows - 7Q10</li> <li>1.3.5 Total Dissolved Gas Total Maximum Daily Load</li> </ul>	6 7 7 7
1.4 Project Operations	
1.4.1 2013 Rocky Reach Operations Plan 1.4.2 Habitat Conservation Plan	
1.4.3 Other International and Regional Agreements	9
1.4.4 Spill Operations	
<b>1.5 Spill and Total Dissolved Gas Compliance - Previous Year (2012)</b> 1.5.1 TDG Compliance 2012	
1.5.2 TDG Activities Implemented 2012	
1.5.3 TDG Structural Measures Implemented in 2012	
2. Proposed 2013 Action Plan to achieve TDG standards	15
2.1 Operational TDG Abatement Measures	.15
2.2 Proposed Structural TDG Abatement Measures and Technologies	.16
3. Physical and biological Monitoring and Quality Assurance	17
3.1 Fixed-Site Monitoring Stations for TDG	
<ul><li>3.1.1 Fish Spill Season (April 1 – August 31)</li><li>3.1.2 Non-Fish Spill Season (September 1 – March 31)</li></ul>	
3.2 Quality Assurance	
3.3 Biological (Gas Bubble Trauma) Monitoring Plan	.20
4. TDG Compliance Reporting Methods	21
4.1 Water Quality Web-Site	.21
4.2 Notifications	.21
4.3 Annual Report	.21
4.4 Determination of Compliance in Year 5	.22
5. Updates to the Gas Abatement Plan	23

## LIST OF FIGURES

Figure 1 Location	of Rocky Reach Project on the	Columbia River	5
Figure 2 Location	of forebay and tailrace fixed m	nonitoring stations at the Rocky	Reach Project 19

#### LIST OF TABLES

Table 1	Comparison of 10-yr average flows to 2012 flows at Rocky Reach Project	. 6
Table 2	Summary of Spill and TDG compliance at the Rocky Reach Project in 2012	14

#### LIST OF APPENDICES

- Appendix A: Rocky Reach Habitat Conservation Plan
- Appendix B: 2013 Rocky Reach TDG Operational Plan
- Appendix C: 2013 Operations Plan FERC License Requirement (Article 402)
- Appendix D: 2010 Quality Assurance Project Plan Rocky Reach Water Quality Monitoring and Reporting
- Appendix E: 2012 Gas Abatement Annual Report
- Appendix F: Response to Comments

#### **EXECUTIVE SUMMARY**

This Total Dissolved Gas Abatement Plan (GAP) is being submitted to the Washington State Department of Ecology (Ecology) as required by the 401 Water Quality Certification (401 Certification) for the Rocky Reach Hydroelectric Project (Project) and by Washington Administrative Code (WAC) 173-201A-200. This section of the WAC allows Ecology to temporarily adjust TDG criteria to aid downstream migrating juvenile fish<sup>1</sup> passage past hydroelectric dams when consistent with an Ecology-approved gas abatement plan. Chelan County Public Utility District No.1 (Chelan PUD) has prepared this annual GAP to provide an overview of operational implementation actions Chelan PUD will take at the Project during 2013 to meet TDG requirements, while ensuring the fish passage requirements are met as set forth in the Rocky Reach Habitat Conservation Plan (HCP) and Anadromous Fish Agreement. This GAP includes plans for physical and biological monitoring and is accompanied by the fisheries management plan (HCP), Rocky Reach Operations Plan, TDG Operational Plan, a Quality Assurance Project Plan for Rocky Reach Water Quality Monitoring and Reporting, and the Gas Abatement Annual Report.

Washington State water quality standards provide for a temporary exemption for elevated TDG levels to allow increased downstream migrating juvenile fish passage without causing more harm to fish populations than caused by turbine fish passage. Washington state water quality standards provide different standards for total dissolved gas (TDG) during the non-fish and fish-spill seasons to aid fish passage. In the 401 certification for the Rocky Reach project, the non-fish spill season is defined as September 1 through March 31 and the fish-spill season is April 1 through August 31. The following special fish passage exemptions for the Snake and Columbia Rivers apply when spilling water at dams is necessary to aid fish passage:

- TDG must not exceed an average of 115% as measured in the forebay of the next downstream dams and must not exceed an average of 120% as measured in the tailraces of each dam (these averages are measured as an average of the twelve highest consecutive hourly readings in any one day, relative to atmospheric pressure).
- A maximum TDG one hour average of 125% must not be exceeded during spill for fish passage.

The goal of the Rocky Reach Total Dissolved Gas Abatement Plan (GAP) is to implement measures to achieve compliance with the Washington state water quality standards for TDG in the Columbia River at

<sup>&</sup>lt;sup>1</sup> Unless otherwise noted "fish" refers to downstream migrating juveniles.

the Project while continuing to meet the fish passage and survival standards set forth in the Rocky Reach HCP and Anadromous Fish Agreement. These plans are provided as Appendix A.

To meet the above stated goal, Chelan PUD plans to implement applicable operational measures specified in Section 5.4.1(b) of the 401 Certification. These measures include, but are not limited to:

- 1. Minimizing voluntary spill.
- During downstream migrating juvenile fish passage, managing voluntary spill levels in real time in an effort to continue meeting TDG numeric criteria, using the TDG Operational Plan (Appendix B).
- 3. Minimizing spill, to the extent practicable, by scheduling maintenance based on predicted flows.
- 4. Avoiding spill by continuing to participate in the Hourly Coordination Agreement, or any successor agreement to which Chelan PUD is a party, to the extent it reduces TDG.
- 5. Maximizing powerhouse discharge as appropriate up to 212 kcfs.
- 6. Implement alternative spillway operations, using of gates 2 through 12, to determine whether TDG levels can be reduced without adverse effects on fish passage. If effective, implement to reduce TDG. (Chelan PUD is currently analyzing data collected during two seasons of testing alternative spillway operations).

Additionally, Chelan PUD proposes to implement the following measures, as required by the 401 Certification:

- 1. Consult with Ecology if there are any non-routine operational changes that may affect TDG.
- Monitor for TDG at Chelan PUD's fixed-site monitoring stations. TDG data will be collected on an hourly basis throughout the year and will be reported to U.S. Army Corps of Engineers Reservoir Control Center's website.
- Prepare an annual report summarizing Chelan PUD's flow, TDG, GBT monitoring, and fish study results, and, in accordance with the previous (2011) GAP, submit to Ecology by December 31.

### **1. INTRODUCTION**

Public Utility District No. 1 of Chelan County (Chelan PUD) owns and operates the Rocky Reach Hydroelectric Project (Project), located on the Columbia River downstream of Wells Dam (Figure 1). The Project is licensed as Project No. 2145 by the Federal Energy Regulatory Commission (FERC). The 401 Water Quality Certification (401 Certification) for the Project was issued by the Washington State Department of Ecology (Ecology) on March 17, 2006. The 401 Certification terms and conditions are incorporated in the new FERC license to operate the Project which was issued on February 19, 2009. Section 5.4.3 of the 401 Certification requires Chelan PUD to submit an annual total dissolved gas abatement plan (GAP) in accordance with Ecology's water quality standards for total dissolved gas (TDG) by April 1 of the year of implementation.

This GAP is being submitted to Ecology as a condition of the 2006 Special Fish Passage Exemption (WAC 173-201A-200(1)(f)) and Section 5.4.3 of the 401 Certification. Chelan PUD respectfully submits this GAP with the goal of receiving a temporary exemption for TDG commencing with the 2013 fish<sup>2</sup> spill season. This GAP provides details associated with proposed 2013 operations and activities to achieve TDG standards, a review of any proposed structural TDG abatement measures and technologies, and physical and biological monitoring plans.

## **1.1 Project Description**

The Rocky Reach Project is owned and operated by Chelan PUD and is located on the Columbia River at river mile 474, about seven miles upstream of the city of Wenatchee. Construction of the dam and powerhouse began in 1956 and the project was completed and put into production in 1961. The impounding structures are a mass of reinforced concrete consisting of a forebay wall section about 460 feet long, a combined intake and powerhouse section 1,088 feet long, a non-overflow center dam spillway that is 740 feet long consisting of 12 bays, each controlled by a 50 foot wide, 58 foot high radial gate. A 2,000-foot sub-surface cutoff consisting of a grout curtain and a compacted impervious barrier limits seepage through a terrace forming the east bank.

The forebay wall consists of mass concrete gravity blocks of various heights, with a maximum height of 118 feet. The service bay connects the forebay wall to the powerhouse. The powerhouse contains 11

<sup>&</sup>lt;sup>2</sup> Unless otherwise noted "fish" refers to downstream migrating juveniles.

units, each 86 feet wide and about 200 feet long. The Project's FERC authorized installed capacity is 865.76 megawatts.

The Project contains an upstream (adult) fish passage facility consisting of a fish ladder located downstream of the forebay wall with three entrances, and a juvenile bypass system (JBS) which began operation in 2003 to provide downstream fish passage for juvenile salmon and steelhead. The JBS consists of a surface collection system adjacent to the forebay wall, intake screens, and a bypass conduit routed along the downstream side of the powerhouse and spillway, through a fish collection facility, and to an outfall downstream of the Project near the dam's left abutment.

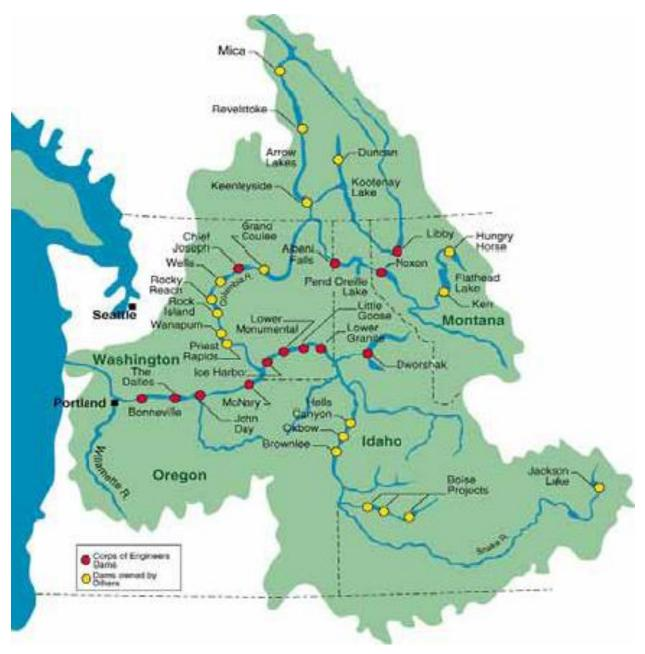


Figure 1. Location of Rocky Reach Hydroelectric Project on the Columbia River.

### **1.2 River Flows**

The climate of the Columbia Basin in eastern Oregon, Washington and British Columbia is best described as desert. The major portion of the precipitation experienced within the basin falls in the form of snow during the period of November through March of each year. Runoff usually occurs from mid-April through July, with the historical peak occurring during the month of June. Storage dams in the U.S. and Canada capture spring and summer high flows to hold for release in the winter months. A comparison of the 10-year average flows to 2012 flows at the Rocky Reach Project is shown below.

Season	10-yr ave flows (2002-2011)	2012 flows	% of 10-yr average
<b>Spring</b> (4/1-5/25)	121.5 kcfs	190.5 kcfs	156.8%
<b>Summer</b> (5/26-8/31)	137.8 kcfs	213.6 kcfs	155.0%

Table 1. Comparison of 10-yr average flows to 2012 flows at the Rocky Reach Project.

## **1.3 Regulatory Framework**

### 1.3.1 Total Dissolved Gas Standards

The Washington State water quality numeric criteria for TDG (WAC 173-201A-200(1)(f)) address standards for the surface waters of Washington State. Under the water quality standards (WQS), TDG shall not exceed 110 percent at any point of measurement in any state water body. However, the TDG criteria may be adjusted to aid fish passage over hydroelectric dams when consistent with an Ecology-approved gas abatement plan. This plan must be accompanied by fisheries management and physical and biological monitoring plans. Ecology may approve, on a per application basis, a temporary exemption to the TDG standard (110 percent) to allow spill for juvenile fish passage on the Columbia and Snake rivers (WAC 173-201A-200(1)(f)(ii)). On the Columbia and Snake rivers there are three separate standards with regard to the TDG exemption. First, in the tailrace of a dam, TDG shall not exceed 125 percent as measured in any one-hour period. Further, TDG shall not exceed 120 percent in the tailrace of a dam and shall not exceed 115 percent in the forebay of the next dam downstream as measured as an average of the 12 highest consecutive (12C-High) hourly readings in any one day (24-hour period). The increased levels of spill resulting in elevated TDG levels are intended to allow increased fish passage without causing more harm to fish populations than caused by turbine fish passage. This TDG exemption provided by Ecology is based on a risk analysis study conducted by the National Marine Fisheries Service (NMFS 2000).

#### 1.3.2 Fish-Spill Season

Section 5.4.2 of the 401 Certification defines the fish-spill (for downstream migrating juveniles) season as April 1 through August 31 of each year. Non-fish spill season is defined as September 1 through March 31, unless otherwise specified in writing to Ecology following consultation with the Rocky Reach Fish Forum and the HCP Coordinating Committee.

#### 1.3.3 Incoming Total Dissolved Gas Levels

During the juvenile fish passage season, TDG concentrations in the Rocky Reach Project forebay are primarily determined by the upstream water management activities of upstream dams.

### 1.3.4 Flood Flows - 7Q10

WAC 173-201A-200(f)(i) states that the water quality criteria for TDG shall not apply when the stream flow exceeds the seven-day, ten-year frequency flood stage. The 7Q10 flood flow for the Rocky Reach Project was calculated to be 252 kcfs.

### 1.3.5 Total Dissolved Gas Total Maximum Daily Load

In 2004, WDOE established a TDG Total Maximum Daily Load (TMDL) for the mid-Columbia River which set TDG allocations for each dam (WDOE 2004). Since special criteria have been established in Washington for "voluntary" spills for fish passage under an approved plan, the TMDL sets TDG loading capacities and allocations for the Mid-Columbia River and Lake Roosevelt, both in terms of percent saturation for fish passage and excess pressure above ambient for non-fish passage. Allocations are specified for each dam and for upstream boundaries. Fish passage allocations must be met at fixed monitoring stations. Non-fish passage allocations must be met in all locations, except for an area below each dam (other than Grand Coulee) from the spillway downstream to the end of the aerated zone. Attainment of allocations will be assessed at monitoring sites in each dam's forebay and tailrace and at the upstream boundaries.

Section 5.4.7 of the Rocky Reach Project 401 Certification states: "*This certification, along with the WQMP and the updated GAP, is intended to serve as the Rocky Reach Project's portion of the Detailed Implementation Plan (DIP) for the Mid-Columbia River and Lake Roosevelt TDG TMDL*".

#### **1.4 Project Operations**

The project is an integral part of the seven-dam Mid-Columbia River Hydroelectric System (Grand Coulee to Priest Rapids). Each of the seven dams is operated in accordance with the terms of the Mid-Columbia Hourly Coordination Agreement (HCA), which seeks to coordinate operations for all of the mid-Columbia projects for the best use of flows for generation and to meet fishery (juvenile and adult) and other environmental resource needs.

Under the Hourly Coordination Agreement, power operations are coordinated to meet daily load requirements through the assignment of "coordinated generation" through Central Control hosted at the Public Utility District No. 2 of Grant County (Grant PUD). Automatic control logic is used to maintain pre-set reservoir levels in order to meet load requirements and minimize involuntary spill. These pre-set reservoir levels are maintained at each project through management of a positive or negative "bias" which assigns a project more or less generation depending on whether the reservoir elevation should be increased or decreased in order to maximize system benefits and minimize involuntary spill.

In addition to the HCA discussed above, the Project operates within the constraints of its FERC regulatory and license requirements, as well as the plans and agreements discussed below.

#### 1.4.1 2013 Rocky Reach Operations Plan

Article 402 of the Rocky Reach License requires an annual *Operations Plan* be submitted to the FERC by February 15 each year for approval (revised submittal date of March 30). This Operations Plan includes the following: (a) descriptions of fisheries (juvenile and adult) and water quality-related operating criteria for the project turbines, the downstream fish passage facility, fishways, spillways, and sluiceways; (b) descriptions of fisheries- and water-quality-related protocols for startup, in-season operation, shutdown, and inspection of the project turbines, the downstream passage facility, fishways (including fish salvage), spillways, and sluiceways; and (c) an annual schedule for operation and inspection of these facilities. The information contained in the annual Operations Plan is relevant to Chelan PUD's TDG abatement activities and is therefore attached for reference as Appendix C to this GAP.

#### 1.4.2 Habitat Conservation Plan

In 2004, the FERC amended the existing license to include the Anadromous Fish Agreement and HCP for the Rocky Reach Project. The HCP is a programmatic approach developed by Chelan PUD and the

fishery agencies and tribes for reducing and eliminating the effects of the Rocky Reach Project on salmon and steelhead.

The Rocky Reach HCP (RR HCP) serves as the foundation for the fisheries management plan at Rocky Reach Dam. It fundamentally describes a 100% No Net Impact (NNI) concept with necessary outcomes required for mainstem passage, habitat improvement and protection, and hatchery programming. All measures proposed in the HCP are intended to minimize and mitigate impacts to the Plan species, to the "maximum extent practicable" as required by the Endangered Species Act. Plan species include: Upper Columbia River (UCR) steelhead, UCR yearling spring Chinook, UCR subyearling summer/fall Chinook, Okanogan River sockeye, and coho salmon. The RR HCP provides for optional tools Chelan PUD may implement to aid in juvenile fish passage past the Project, including spill and the use of the Juvenile Fish Bypass System (JBS). Chelan PUD implements these tools to aid in juvenile fish passage as necessary to ensure success toward NNI.

HCP Phase III (Standards Achieved) has been met for all spring migrants (spring/yearling Chinook, steelhead, and sockeye) at Rocky Reach while operating the JBS exclusively (with no spill).

#### 1.4.3 Other International and Regional Agreements

The Columbia River is managed, and the Project is operated, for fish (juvenile and adult) habitat and flow by the following international and regional agreements:

- <u>Columbia River Treaty</u>: An agreement between Canada and the United States in which Canada has agreed to provide storage for improving flow in the Columbia River to maximize power and flood control.
- <u>Pacific Northwest Coordination Agreement:</u> An agreement among the U.S. Bureau of Reclamation (USBR), the Bonneville Power Administration (BPA), the U.S. Army Corps of Engineers (Corps), and 15 public and private generating utilities to maximize usable hydroelectric energy. Chelan PUD is a member of this agreement.
- <u>Mid-Columbia Hourly Coordination Agreement:</u> An agreement whereby the mid-Columbia PUDs (Chelan, Douglas, and Grant), the Corps, the USBR, and BPA coordinate operations in order to maximize the output of hydroelectric power. Effects have included reducing forebay elevation fluctuations and spill.

- <u>The Federal Columbia River Power System (FCRPS) Biological Opinion</u>, by NOAA Fisheries, applies to actions by the Corps, the USBR, and BPA for impacts on Endangered Species Act (ESA)-listed salmon and steelhead on the Columbia River system. A Technical Management Team sets flow releases and other operations of the FCRPS that determines the daily and weekly flows that will pass through the Project.
- <u>Hanford Reach Fall Chinook Protection Program Agreement:</u> The three mid-Columbia PUDs, NOAA Fisheries, Washington Department of Fish and Wildlife (WDFW), U.S. Fish and Wildlife Service (USFWS), Confederated Tribes of the Colville Indian Reservation, and BPA have agreed to river flow management actions to support Grant PUD's effort the manage flow in the Hanford Reach to protect fall Chinook salmon redds and pre-emergent fry during the spawning to emergence periods (typically October to May).

## 1.4.4 Spill Operations

The standard spill configuration used at Rocky Reach uses gates 2-8 with a minimum discharge per spill bay of about 4 kcfs. The standard spill configuration was designed to create a crown-shaped pattern of turbulent flow below the spillway with decreasing velocities leading toward the upstream migrating adult fishway entrances.

This spill pattern provides favorable guidance conditions for adult migrant salmon and steelhead. This spill configuration and alternate patterns were tested and it was determined this pattern was as good as, if not better than, the alternate patterns for upmigrating salmonids (Schneider and Wilhelms, 2005). The same pattern is used for juvenile downstream migrating fish passage spill. During spill operations, whether for juvenile fish passage, TDG management, or for other purposes, the gates are operated via a computer automated system that follows the spill pattern.

Note that although the above referenced crown-shaped pattern may be as good as, if not better, than tested alternate patterns for upmigrating salmonids, it may not be ideal for TDG. The effect of different spill patterns on TDG may need to be reevaluated in the future if TDG standards cannot be met.

There are basically six main scenarios that may result in spill at Rocky Reach Dam. These include:

*Fish Spill* - Spill is an ineffective method of bypassing downstream migrating juvenile fish away from the turbines at Rocky Reach Dam (Steig et. al., 1997) and, consequently, is not considered as the solution for

the long-term fish passage program. To minimize or eliminate the need for fish spill, Chelan PUD is focusing its efforts on increasing the fish passage efficiency and survival through the juvenile fish bypass system (JBS).

The JBS continues to be the most efficient non-turbine route for downstream migrating juvenile fish passage at the Rocky Reach Project. The JBS does not require spill for its operation.

<u>Spring Fish Spill Operations-</u> Operating the JBS exclusively, <u>with no spill</u>, Chelan PUD has been able to meet the HCP survival standards for the three spring migrants (spring/yearling Chinook, steelhead, and sockeye). Chelan PUD will continue operating the JBS exclusively, with no voluntary spill, during the spring of 2013.

<u>Summer Fish Spill Operations-</u> Summer spill at Rocky Reach for subyearling Chinook will be 9% of day average flow. Commencement of summer spill will be determined using run-timing information at Rocky Reach. Summer spill generally begins in early June and ends in mid-August when 95% of the migration of subyearling Chinook has passed the project.

Due to tag technology limitations and uncertainties regarding their life history (outmigration behavior) no survival studies for subyearling Chinook have been conducted since 2004, nor are any planned at this time.

Additional information about the HCP standards, including annual progress reports are included in Appendix A of this GAP.

<u>Flow in Excess of Hydraulic Capacity</u> - The minimal storage and limited hydraulic capacity of the project occasionally force Chelan PUD to spill water past the project. This spill is required to maintain headwater elevations within the limits set by the project's FERC license (707 feet), to prevent overtopping of the project, and to maintain optimum operational conditions. When spilling for fish or due to excess inflow or generation, the spillway is operated using gate settings that have been shown to limit TDG production and meet fish passage requirements (Schneider and Wilhelms, 2005). To reduce negative impacts of flow in excess of hydraulic capacity Chelan PUD completed and implemented a TDG Operational Plan. This plan is attached as Appendix B. Chelan PUD anticipates implementation of the TDG Operational Plan to be an operational function, requiring no structural modification to the Project.

<u>Plant Load Rejection Spill -</u> This type of spill occurs when the plant is forced off line by an electrical fault, which trips breakers, or any activity forcing the units off line. This is an emergency situation and generally requires emergency spill. When the units cannot pass flow, the flow must be passed by other means, such as spill, to avoid overtopping the dam. During emergency spill, Chelan PUD will implement the TDG Operational Plan. This plan is attached as Appendix B.

<u>Immediate Replacement Spill -</u> Immediate replacement spill is used to manage TDG levels throughout the Columbia River basin. The Technical Management Team (including NMFS, US Army Corps of Engineers, and Bonneville Power Administration) manages this spill. Immediate replacement spill occurs when TDG levels are significantly higher in one river reach than they are in another reach. To balance the TDG levels throughout the basin, spill is reduced and generation increased in the reach with high TDG levels and the energy is transferred to reaches with lower TDG levels where spill is increased. The result is higher generation in the reaches with high TDG levels, increased spill in reaches with lower TDG levels, and equal distribution of TDG levels throughout the basin.

To control TDG levels that may result from immediate replacement spill, Chelan PUD will implement the TDG Operational Plan (Appendix B).

<u>Maintenance Spill -</u> Maintenance spill is utilized for any maintenance activity that requires spill to assess the routine operation of individual spillways and turbine units. These activities include forebay debris flushing, checking gate operation, gate maintenance, and all other maintenance that would require spill. The Federal Energy Regulatory Commission requires that all spillway gates be operated once per year. This operation requires a minimal amount of spill for a short duration annually and is generally accomplished in conjunction with fish passage spill operations.

To control TDG levels that may result from maintenance spill, Chelan PUD will implement the TDG Operational Plan (Appendix B). Chelan PUD anticipates implementation of the TDG Operational Plan to be an operational function, requiring no structural modification to the Project.

*Error in Communication Spill -* Error in communication with the U.S. Army Corps Reservoir Control Center, including computer malfunctions or human error in transmitting proper data, can contribute to spill. Hourly coordination between hydroelectric projects on the river minimizes this type of spill, but it does occur occasionally.

To control TDG levels that may result from error in communication spill, Chelan PUD will implement the TDG Operational Plan (Appendix B). Chelan PUD anticipates implementation of the TDG Operational Plan to be an operational function, requiring no structural modification to the Project.

<u>Reduced Generation Spill</u> – Reduced electric demand on the system can, at times, result in the need to spill water at run-of-the river projects such as Rocky Reach. Hourly coordination between hydroelectric projects on the river can minimize this type of spill, but it does occur.

To control TDG levels that may result from reduced generation spill, Chelan PUD will implement the TDG Operational Plan (Appendix B), when possible. Chelan PUD anticipates implementation of the TDG Operational Plan to be an operational function, requiring no structural modification to the Project.

## 1.5 Spill and Total Dissolved Gas Compliance - Previous Year (2012)

## 1.5.1 TDG Compliance 2012

## Rocky Reach Tailrace 120% Standard

TDG data was collected on 153 days during the 2012 fish spill season in the Rocky Reach tailrace. However, of those 153 days 35 were omitted from the data set used for determination of compliance due to flows exceeding the 7Q10 flow. Of the remaining 118 days when flows were below the 7Q10 flow, the tailrace 12C-High TDG exceeded 120% on **28 days**. Compliance with this standard was 76%.

## Rocky Reach Tailrace 125% Standard

Total hours of TDG data collected during the 2012 fish spill season in the Rocky Reach tailrace equaled 3,664. Of these 3,664 hours; however, 875 hours were omitted from the data set due to flows in exceedance of the 7Q10. Of the remaining 2,789 hours when flows were below the 7Q10 flow, hourly tailrace TDG levels exceeded 125% **for 2 hours**.

Compliance with this standard was 99.9%.

## Downstream (Rock Island) Forebay 115% Standard

TDG data was collected on 151 days during the 2012 fish spill season in the Rock Island forebay. However, of those 151 days 94 were omitted from the data set used for determination of compliance due to flows exceeding the 7Q10 flows or upstream forebay 12C-High TDG exceeding 115% . Of the remaining 57 days when flows were below the 7Q10 flow and the upstream forebay 12C-High TDG was below 115%, the Rock Island forebay 12C-High TDG exceeded 115% on **six days**. Compliance with this standard was 89%

Monitoring Dates	% Spill (includes voluntary and involuntary)	Average Daily Spill Volume (kcfs)	% Compliance with 120% Tailrace Standard	% Compliance with 125% Tailrace Standard	% Compliance with 115% Downstream Forebay TDG Standard
4/1 - 8/31	20.3	48.5	76	99.9	89

Table 2. Summary of S	nill and TDG Com	oliance at the Rocky	Reach Project in 2012
Table 2. Summary of S	pin and TDO Com	mance at the Rocky	Reach 1 Toject III 2012

## 1.5.2 TDG Activities Implemented 2012

As defined in Section 5.4.1(b) of the 401 Certification, Chelan PUD implemented six actions to minimize voluntary and involuntary spill at Rocky Reach in order to meet TDG water quality standards. The primary operational action to reduce spill at the Rocky Reach Project was the implementation of the operational spill programs and the ability to minimize spill through operation of the JBS. These efforts included:

- Minimizing voluntary spill.
- During fish passage, managing voluntary spill levels in real time to meet TDG numeric criteria.
- Minimizing spill, to the extent practicable, by scheduling maintenance based on predicted flows.
- Avoiding spill by continuing to participate in the Hourly Coordination Agreement.
- Maximizing powerhouse discharge as appropriate up to 212 kcfs.
- Continued testing three alternate spillway configurations to determine if any would be efficient at minimizing TDG. The data from the two years of testing (2011 and 2012) is currently being analyzed and is expected to be completed in the next six months. Chelan PUD will provide a summary to Ecology once analysis is complete.

## 1.5.3 TDG Structural Measures Implemented in 2012

No structural gas abatement measures were proposed or implemented at the Rocky Reach Project in 2012.

## 2. PROPOSED 2013 ACTION PLAN TO ACHIEVE TDG STANDARDS

The following sections describe TDG abatement measures proposed for implementation during 2013 to achieve compliance with TDG water quality standards.

## **2.1 Operational TDG Abatement Measures**

Section 5.4.1(b) of the 401 Certification requires Chelan PUD to manage spill toward meeting water quality criteria for TDG during all flows below 7Q10 levels, but only to the extent consistent with meeting the passage and survival standards set forth in the HCP and Anadromous Fish Agreement<sup>3</sup>. During the 2013 fish spill season, Chelan PUD proposes to use a combination of the following measures as needed to meet water quality criteria for TDG:

### 1. Minimize voluntary spill

Success of the JBS has enabled Chelan PUD to reduce spill required for fish passage.

### 2. Manage voluntary spill in real time

During fish passage, manage voluntary spill levels in real time in an effort to continue meeting TDG numeric criteria, using the TDG Operational Plan (Appendix B). The TDG Operational Plan is updated annually and routed to the project operators. It provides the operators a list of actions they are to follow if TDG meets the designated thresholds.

#### 3. Minimize involuntary spill

Minimize involuntary spill, to the extent practicable, by scheduling maintenance based on predicted flows.

#### 4. Participate in Hourly Coordination Agreement

Chelan PUD endeavors to avoid involuntary spill by continuing to participate in the Hourly Coordination Agreement, or any successor agreement to which Chelan PUD is a party, to the extent it reduces TDG.

## 5. Maximize powerhouse discharge as appropriate up to 212 kcfs.

#### 6. Implement alternative spillway operations

Chelan PUD has conducted two years of alternative spillway configuration testing (2011 and 2012), the data of which is currently being analyzed. Data analysis is expected to be completed in the next six months. Chelan PUD does not plan to conduct any further studies at this time, unless the data analysis indicates more data is necessary to reach a conclusion regarding the likelihood of implementation of a configuration reducing TDG while not effecting fish passage.

If the data analysis concludes that one or more of the tested configurations can reduce TDG while not effecting fish passage, Chelan PUD will plan for the implementation of said configuration(s).

 $<sup>^{3}</sup>$  Additional conditions used to determine compliance with the water quality criteria for TDG can be found in Sections 5.4.1(d)-(g) of the 401 Certification, as well as Section 4.4 of this Plan.

Per Section 5.4.5 of the 401 Certification, operational and structural changes that may affect TDG must be subject to review and approval by Ecology during the design and development phase to assure that such changes incorporate consideration of TDG abatement, when appropriate.

## 2.2 Proposed Structural TDG Abatement Measures and Technologies

No structural gas abatement measures are planned at the Rocky Reach Project in 2013. Chelan PUD will continue to monitor and investigate the feasibility of implementing new technologies as they become available.

## **3. PHYSICAL AND BIOLOGICAL MONITORING AND QUALITY ASSURANCE**

The following sections describe Chelan PUD's TDG compliance monitoring program. The program includes a fixed-site monitoring program and a quality assurance protection plan.

## 3.1 Fixed-Site Monitoring Stations for TDG

Chelan PUD currently maintains two fixed monitoring stations (FMS) at the Rocky Reach Project to monitor hourly TDG levels annually from April through August. The fixed monitoring stations are installed to a depth of approximately 15 feet. This depth varies as the forebay and tailrace river elevations fluctuate with river flows. This depth variation is not expected to affect the accuracy of the TDG readings because the instruments are located below the depth where gas bubbles form on the membrane and are deep enough in the water column to not be affected by near surface temperature gradients.

The forebay fixed monitoring station (Figure 2) is located on the upstream side of the dam, affixed to the corner between the powerhouse and spillway, approximately mid-channel. The tailrace fixed monitoring station (Figure 2) is located approximately 0.38 mile downstream of the dam. The standpipe is affixed to the downstream side of a pier nose supporting the juvenile bypass system outfall pipe. This location is east of mid-channel, and is minimally impacted by powerhouse flows when the project is passing water over the spillway (Schneider and Wilhelms, 2005).

Chelan PUD will enter into a Professional Services Agreement with Columbia Basin Environmental (CBE) to perform calibrations and equipment maintenance during the 2013 monitoring season. Calibration and equipment maintenance will be conducted monthly during the fish spill season, and every other month during the non-fish spill season. It is anticipated at this time that Chelan PUD will continue to contract with CBE into the future. QA/QC measures will be accomplished through training in instrument maintenance, operation, and factory prescribed calibration methods. A detailed log will be maintained for all work done on the monitoring equipment, including monthly maintenance, calibration, exchange of instruments, and any other pertinent information. Redundant measurements with a mobile instrument to verify the accuracy of the in-situ instruments will be conducted during the calibrations.

## 3.1.1 Fish Spill Season (April 1 – August 31)

TDG measurements will be recorded throughout the fish spill season at 15-minute intervals, enabling plant operators to adjust spill volumes to maintain gas levels to prevent exceedances of the TDG criteria.

These 15-minute intervals will be averaged into hourly readings for use in compiling daily and 12-hour averages. Beginning April 1 all hourly data will be forwarded to Chelan PUD headquarters building and then onto the US Army Corps of Engineers Reservoir Control Center (<u>http://www.nwd-wc.usace.army.mil/report/tdg.htm</u>) where the data is currently posted on a nearly hourly basis.

## 3.1.2 Non-Fish Spill Season (September 1 – March 31)

TDG measurements will also be recorded throughout the non-fish spill season at 15-minute intervals. These 15-minute intervals will be averaged into hourly readings for use in determining daily high TDG levels. All hourly data will be forwarded to Chelan PUD headquarters building and then onto the US Army Corps of Engineers Reservoir Control Center (<u>http://www.nwd-wc.usace.army.mil/report/tdg.htm</u>) where the data is currently posted on a nearly hourly basis.



Figure 2. Location of forebay and tailrace fixed monitoring stations at Rocky Reach Project.

## 3.2 Quality Assurance

Section 5.7.3 of the 401 Certification requires Chelan PUD to maintain a TDG monitoring program that is at least as stringent as the QA/QC calibration and monitoring procedures and protocols developed by the USGS monitoring methodology for the Columbia River.

Chelan PUD has developed its QA/QC protocols following established protocols by other resource agencies conducting similar monitoring programs, such as the USGS, U.S. Army Corps of Engineers, and other mid-Columbia River Dam operators, as well as HydroLab Corporation's recommendations. These QA/QC protocols are included in Chelan PUD's Quality Assurance Project Plan (QAPP) (Appendix D) per Section 5.7.2 of the 401.

## 3.3 Biological (Gas Bubble Trauma) Monitoring Plan

Section 5.4.1 (c) of the 401 Certification requires Chelan PUD to prepare and implement a one-time study of Gas Bubble Trauma (GBT). In coordination with the RRFF and the HCP Coordinating Committee, Chelan PUD plans to prepare a one-time GBT study plan for resident species in the Rock Island reservoir in spring 2013 and submit the plan to Ecology for their review and approval.

In addition, Chelan PUD, in conjunction with the Fish Passage Center (FPC), will continue to conduct (GBT) monitoring at the Rock Island Bypass Trap. Random samples of 100 spring chinook, steelhead and subyearling chinook will be examined two days per week during the sampling season (April 1<sup>st</sup> to August 31<sup>st</sup>). Examinations for GBT symptoms will follow a standardized FPC protocol. The results of this monitoring effort will be included in the annual report (see Section 4.3 below). Though not required by the Rocky Reach 401 Certification, GBT data collected at Rock Island will be useful for the Year 5 Determination of Compliance (see Section 4.4 below).

## 4. TDG COMPLIANCE REPORTING METHODS

## 4.1 Water Quality Web-Site

Section 5.7.6 of the 401 Certification requires hourly TDG information be made available to the public via Chelan PUD's website, as close to the time of occurrence as technologically feasible. To meet this requirement, Chelan PUD maintains a link on its website that directs the public to the U. S Army Corps of Engineers Reservoir Control Center (<u>http://www.nwd-wc.usace.army.mil/report/tdg.htm</u>) where the data is currently posted on a nearly hourly basis.

## 4.2 Notifications

Chelan PUD shall notify Ecology, Central Regional Office, Water Quality Program within 48 hours (either before or after) of any TDG spill; this includes the start of spill for fish, as defined in Section 1.2.1 above, and any deviation from the TDG Operational Plan or the fish spill plan that adversely affects TDG levels. This notification may be either electronic or by letter.

## 4.3 Annual Report

Chelan PUD will provide Ecology with a draft GAP annual monitoring report (GAP Report) by October 31 of each year for initial review and comment. Chelan PUD will submit the final report by December 31 of that same year. The GAP Report will include:

- Flow over the preceding year (cfs over time);
- Spill over the preceding year (cfs and duration);
- Reasons for spill (e.g. for fish, turbine down time);
- TDG levels during spill (hourly) (to include fish spill season and non-fish spill season);
- Summary of exceedances and what was done to correct the exceedances;
- Results of the fish passage efficiency (FPE) studies and survival per the HCP;
- Result of biological monitoring (gas bubble trauma) at Rock Island Bypass Trap (conducted in conjunction with the Fish Passage Center);
- Results of QA/QC implementation;

• Analysis of monitoring data for confirmation or refinement of the regression equations in the WQMP<sup>4</sup> used to predict compliance with TDG numeric criteria.

The analysis of monitoring data for confirmation or refinement of the regression equations in the WQMP used to predict compliance with TDG numeric criteria will include the following steps:

- Input relevant 2008 (post relocation of tailrace fixed monitoring site) and 2009-2012 data,
- Analyze to see if the relationship between quantity of spill and TDG yields a similar or different regression than that predicted for site FOP1 (located just downstream and landward of the current tailrace monitoring site (Figure 2)) in Schneider and Wilhelms (2005),
- If regression is different, look for patterns that may explain the difference,
- Determine if any differences in the regression affect the predictions in Schneider and Wilhelms (2005) to meet TDG standards up to 7Q10 flows.

## 4.4 Determination of Compliance in Year 5

As per Section 5.4.1(d) of the 401 Certification, in Year 5 (February 2013 to January 2014) of the effective date of the New License, Chelan PUD shall prepare a report summarizing the results of all TDG studies performed to date, and describing whether compliance with the numeric criteria has been attained. This report will be submitted to Ecology by January 31, 2014.

<sup>&</sup>lt;sup>4</sup> The WQMP is a response to Ecology's request that the PUD provided the scientific and biological basis for Ecology's Section 401 certification. It is the principal supporting document for the 401. As stated in Chapter 2 of the Comprehensive Plan (Attachment B to the Rocky Reach Settlement Agreement):

<sup>&</sup>quot;Ecology is a participant in the Settlement Group negotiating conditions for relicensing of the Project, and has requested that Public Utility District No. 1 of Chelan County (Chelan PUD) help provide the scientific and biological basis for Ecology's Section 401 Certification. The Settlement Group has developed a Comprehensive Plan that provides the rationale and details behind proposed license articles that the Settlement Group will recommend for inclusion in the New License to be issued by FERC. The Rocky Reach Water Quality Management Plan is in response to Ecology's request and is contained in this chapter of the Comprehensive Plan.

The WQMP includes project background; background water quality; management considerations and options investigated; and protection, mitigation, and enhancement measures.

## **5. UPDATES TO THE GAS ABATEMENT PLAN**

As per Section 5.4.3 of the 401 Certification, the GAP will be revised annually, to reflect any new or improved information and technologies, and submitted to Ecology for review and approval, by April 1 of the year of implementation.

Additionally, beginning in year 10, and every 10 years thereafter, the revised annual GAP shall include a review of reasonable and feasible gas abatement options to incrementally reduce TDG caused by the Project, in light of new information and technology. If any reasonable and feasible measures are identified, Chelan PUD shall present the data and analysis to the Rocky Reach Fish Forum and develop an implementation plan. The implementation plan shall be included in the GAP for review and approval by Ecology.

## **6. CONCLUSIONS**

Pending approval by Ecology, implementation of the measures presented in this 2013 GAP are intended to ensure compliance with the Washington state water quality standards for TDG in the Columbia River at the Rocky Reach Project during the fish spill season while continuing to meet the fish passage and survival standards set forth in the Rocky Reach HCP and Anadromous Fish Agreement. This GAP will be updated annually to reflect any changes in implementation schedules, new or improved technologies, or TDG abatement measures.

## **Literature Cited**

- Federal Energy Regulatory Commission (FERC). 2009. Order on Offer of Settlement and Issuing New License, Project No. 2145-060.
- Schneider, M.L. and S.C. Wilhelms. 2005. Rocky Reach Dam: Operational and Structural Total Dissolved Gas Management. Prepared by COE, Engineer Research and Development Center, for Chelan PUD. July 2005. <u>http://www.chelanpud.org/rr\_relicense/study/reports/7773\_1.pdf</u>
- Steig, T.W., R. Adeniyi, and V. Locke. 1997. Hydroacoustic evaluation of the fish passage through the powerhouse, the spillway, and the surface collector at Rocky Reach Dam in the spring and summer of 1997. Report by Hydroacoustic Technology, Inc. to Chelan Co. PUD, Wenatchee, Wash.
- Washington State Department of Ecology (Ecology). 2004. Total Maximum Daily Load for Total Dissolved Gas in the Mid-Columbia River and Lake Roosevelt. Submittal Report. Prepared jointly by the U.S. Environmental Protection Agency and the Washington State Department of Ecology in cooperation with the Spokane Tribe of Indians. Ecology Publication Number 04-03-002. June 2004.
- Washington State Department of Ecology (Ecology). 2006. Section 401 Water Quality Certification for the Rocky Reach Hydroelectric Project. Order# 3155 dated March 17, 2006.

## APPENDIX A

## **Rocky Reach Habitat Conservation Plan**

The Rocky Reach Habitat Conservation Plan can be found at: http://www.midcolumbiahcp.org/RR\_HCP.pdf

# APPENDIX B

2013 Rocky Reach TDG Operational Plan

### 2013 Rocky Reach TDG Operational Plan

### **During Fish Spill Season (April 1 – August 31)**

#### (All spill between these dates is subject to the actions contained in this plan.)

#### Protocol

1. If tailrace TDG average is greater than 120% for the 6-hour average

- reduce spill by 3 kcfs
- monitor for 1 hour
- if the 6-hr average TDG >120%, reduce spill by another 2 kcfs
- monitor for 1 hour
- continue reducing spill by 2 kcfs until 6-hr average TDG is less than 120% for one full hour
- if after reducing spill to control TDG levels, TDG drops below 118% for one full hour, increase spill by 2 kcfs and monitor \*\*

### 2. If tailrace TDG is greater than *125% for 1 hr*

- follow protocol outlined above, but instead, use one-hour TDG levels of 125% as the metric
- continue until TDG is less than 125% for 1 hr and until the 6-hr average TDG <120%

If you receive a call from RI advising that the RI forebay is out of compliance (greater than 115%) and the RR forebay is 115% or less, reduce spill by 3 kcfs. Two hours after reducing spill, call RI to determine what the RI forebay gas levels are. If still above 115%, reduce spill another 2 kcfs. If after reducing spill for this reason, the Rock Island forebay drops to less than 113%, Rock Island will call again and advise. At this point, increase back to the hourly spill volume target by increasing spill in the reverse order it was decreased. For example, if to bring the RI forebay back into compliance, it was necessary to reduce spill by a total of 5 kcfs, begin by increasing spill by 2 kcfs, wait two hours, and call RI to determine what the forebay TDG levels are. If TDG is still below 115%, increase spill by 3 kcfs (back to the target volume in this case). This will allow for a ramping effect, rather than an open/shut effect which could bump the Rock Island forebay TDG levels back out of compliance (>115%).

**\*\* Note**: It will not be necessary to monitor for one full hour after re-opening if it appears that TDG is approaching the upper threshold, rather, the procedure will repeat upon reaching the threshold. It is anticipated that in time, the operators will "get a feel" for how much change in TDG will occur as a result of opening or closing gates and it will be possible to hold the TDG around 118% or 119% or so. Once the operators have this down, instead of closing a gate entirely, it may only be necessary to close partially, and visa versa for the opening process.

## **APPENDIX C**

## **Operations Plan**

## FERC License Requirement (Article 402)

The 2013 Rocky Reach Operations Plan can be found at the following link:

(The 2013 Rocky Reach Operations Plan is currently in development. The FINAL Operations Plan will be made available upon completion.)

## APPENDIX D

## 2010 Quality Assurance Project Plan Rocky Reach Water Quality Monitoring and Reporting

The 2010 Quality Assurance Project Plan can be found at:

http://www.chelanpud.org/departments/licensingCompliance/rr\_implementation/ResourceDocu ments/33937.pdf

## APPENDIX E

## 2012 Gas Abatement Annual Report

The 2012 Gas Abatement Annual Report can be found at:

http://www.chelanpud.org/departments/licensingCompliance/rr\_implementation/ResourceDocu ments/39852.pdf

# APPENDIX F

**Response to Comments** 

Response to Comments on the Draft Rocky Reach Gas Abatement Plan				
Section, Paragraph	Agency Comment (Provided in email on 2/27.)	Chelan PUD Response		
General	Whenever you mention fish, could you identify whether you mean downstream migrating juveniles or upstream migrating adults?	A footnote has been added at the first use of "fish" in the Executive Summary and Body of the Plan to clarify that "fish" refers to downstream migrating juveniles, unless otherwise noted.		
Section 1.5.2	First sentence: "Chelan PUD implemented five actions", but six are listed in the following bulleted section.	Thanks for the catch. Five has been changed to six.		
Section 2.1, 1 <sup>st</sup> paragraph	It is important to include or reference Subsections 5.4.1(d)-(g) of the 401 Certification; otherwise the first sentence (referencing 5.4.1(b) alone might be misinterpreted. Please summarize and reference (or include) these subsections.	A footnote has been added that states additional conditions regarding determination of compliance can be found in Sections 5.4.1 (d)-(g) of the 401 Certification, as well as in Section 4.4 of the Plan.		
Section 2.1	No. 6.: It is great to hear that you are analyzing the data. Could you include a date or timeframe by which you expect the analysis to be complete? (E.g., "Within the next six months" is okay, if that is what you think it will take.	The bullet has been revised to reflect that data analysis is expected to be completed in the next six months.		
Appendix B	Protocol 1 – the first sentence refers to TDG exceedances for a 6-hour average. It seems you could significantly improve compliance with the 120% standard by reducing spill sooner.	Though Chelan PUD agrees that improvements to compliance might be made by altering the protocol, it is not certain at this time that improvements could indeed be realized. Therefore, Chelan PUD will discuss internally and analyze existing data to determine if altering the protocol could improve compliance with the 120% standard.		