TRIBUTARY BARRIERS PHOTOGRAPHS

2008

March 2008



Public Utility District No. 1 of Chelan County Wenatchee, Washington


TABLE OF CONTENTS

INTRODUCTION	
FIRST CREEK	2
FISH CREEK	5
GOLD CREEK	
GRADE CREEK	
MITCHELL CREEK	
PRINCE CREEK	
RAIL ROAD CREEK	
SAFETY HARBOR	
TWENTY-FIVE MILE CREEK	

INTRODUCTION

This document contains photographs of tributary mouths taken in March 2008. Theses tributaries are primary candidates for removing barriers to upstream fish passage, primarily to Westslope cutthroat trout, through the Tributary Barrier Removal Project. These photographs are intended to provide Lake Chelan Fishery Forum members with updates to existing conditions at tributaries surveyed during the Tributary Barrier Analysis (2000) and Fisheries Investigation (2000) studies that were conducted as part of Lake Chelan relicensing baseline studies.

FIRST CREEK





FISH CREEK















GOLD CREEK









GRADE CREEK






MITCHELL CREEK







PRINCE CREEK








RAIL ROAD CREEK







SAFETY HARBOR









TWENTY-FIVE MILE CREEK







